

## Exhibit E



Prepared For: AT&T Mobility Site Name: Jackson Black Mountain ~ #2524 Site Address: Black Mountain Road

Jackson, NH 03846

Prepared By: Caron & Associates Design LLC

> Benjamin E. Caron 301 Concord Street Haverhill, MA 01830 (978) 360-3671 ben@cadsims.com


**General Informations** 

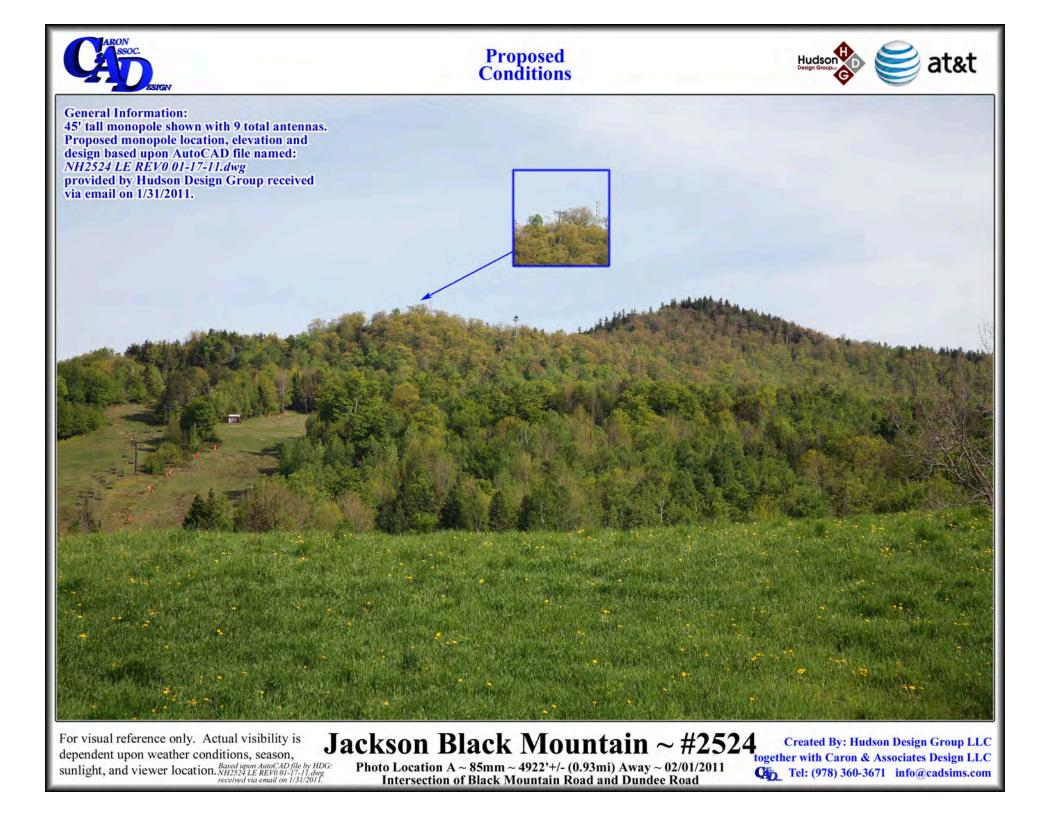
45° tell monopole shown with 9 total antennas. Proposed monopole location, elevation and design based upon AutoCAD file nameth *NH2524 UE REVO 01-17-ULdwg* provided by Hudson Design Group received via email on 1/81/2011.

For visual reference only. Actual visibility is dependent upon weather conditions, season, sunlight, and viewer location. Based upon AutoCAD file by HDG: NH2524 LE REV0 01-17-11.dvg received via email on 1/31/2017.

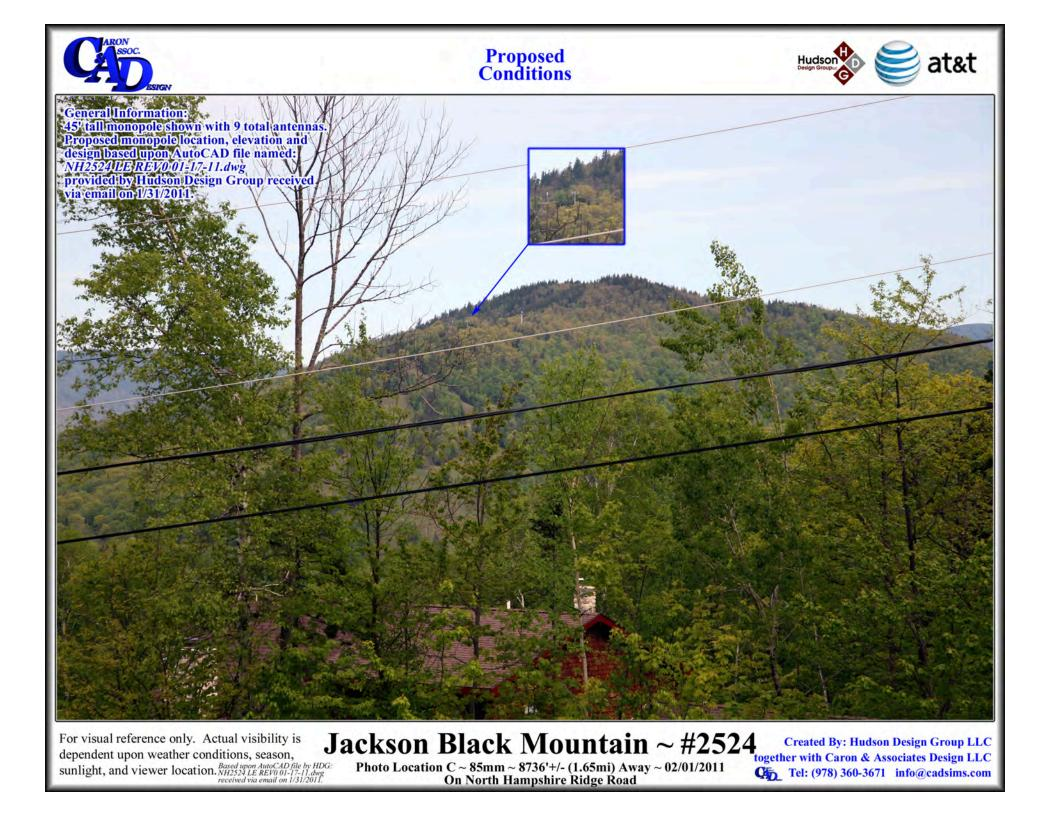
Jackson Black Mountain ~ #2524 Photographic Renderings ~ 02/01/2011

Created By: Hudson Design Group LLC together with Caron & Associates Design LLC Tel: (978) 360-3671 info@cadsims.com



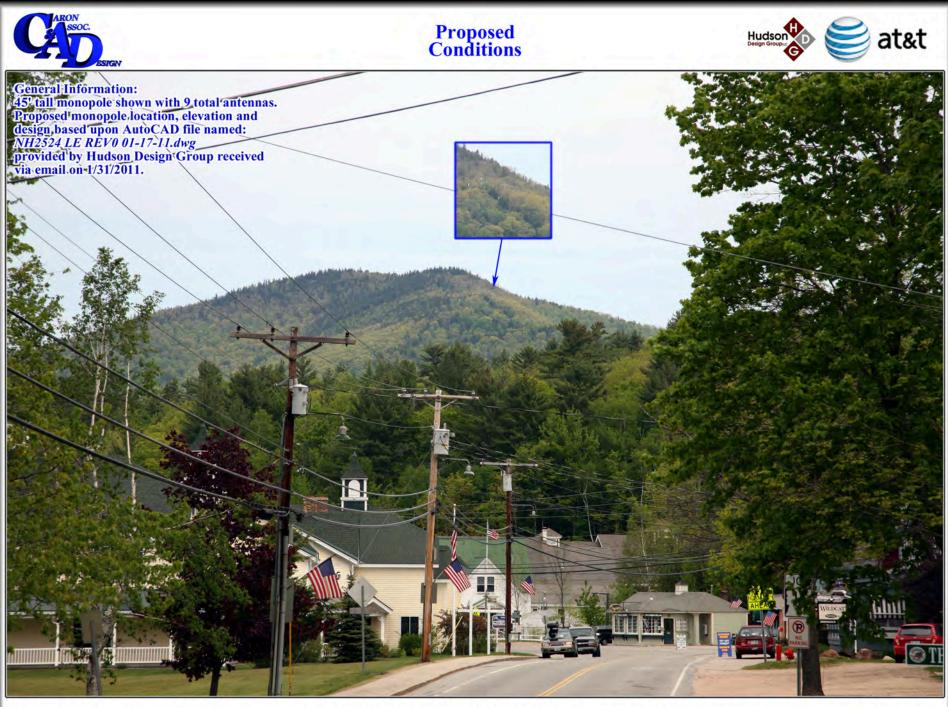












For visual reference only. Actual visibility is dependent upon weather conditions, season, sunlight, and viewer location. Based upon AutoCAD file by HDG: NH2524 LE REVO 01-17-11.dwg received via email on 1/31/2011.

## Jackson Black Mountain ~ #2524 Created By: Hudson Design Group LLC together with Caron & Associates Design LLC Photo Location F ~ 105mm ~ 13,088'+/- (2.48mi) Away ~ 02/01/2011 Intersection of Thorn Hill Road and Village Road

**C** Tel: (978) 360-3671 info@cadsims.com



dependent upon weather conditions, season, sunlight, and viewer location. *Based upon AutoCAD file by HDG: received via email on 1/31/2011.* 

Photo Location G ~ 105mm ~ 13,543'+/- (2.56mi) Away ~ 02/01/2011 From Pinkham Notch Road (Route 16) Created By: Hudson Design Group LLC together with Caron & Associates Design LLC Tel: (978) 360-3671 info@cadsims.com